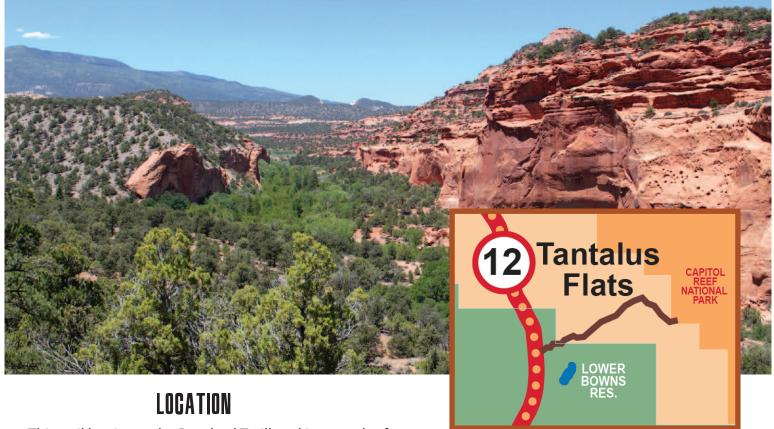
# TANTALUS FLATS







This trail begins at the Rosebud Trailhead just south of Pleasant Creek Campground on Scenic Byway 12.

### TRAIL TYPE

This trail is for biking only. There are however other hiking and ATV trails that cross with this one.

### DISTANCE

This trail length can very depending of what you decide to do. Details are on the next page under the heading "Do It At Your Own Pace."

## **DIFFIGULTY**

This trail is moderate. At the trailhead the elevation is 8,600 ft and the lowest point is 6,500 ft. so there is slight elevation varitation throughout.

## TRAIL DESCRIPTION

The trial is mostly maintained road and trails.

#### **EQUIPMENT**


This is the information for the mountain biking trail in that area.

#### ENVIRONMENT

This trail may start in the mountains but it can be extremely hot in the summer time as you descend in elevation.

#### SAFETY

Be sure that you have enough water to complete the whole trail. Also, be sure to check the weather.




# TAKE IN THE VIEWS.

This trail is a spectacular ride through Capitol Reef country. The splendor of the Henry Mountains combined with the beauty of the red desert rock monoliths create a unique and beautiful view for all who ride this trail.

# GET A CLOSER LOOK.

As you ride along the changing landscape of the area, you will come across beautiful mountain vegetation to desert rock. The trail blends from mountain to desert so flawlessly you will hardly notice. As stop and take a closer look you will be refreshed because of natures wonders.





**Trail tip:** The closest communities for lodging and other services are Grover, Teasdale, Torrey.

If you have any further questions, please contact us at:

1-435-425-3365 info@capitolreef.travel

www.capitolreef.org

# DO IT AT YOUR OWN PACE.

Just above Lower Bowns Reservoir follow the road on a strong northeast direction toward Tantalus Flats where the road can be followed east toward Capitol Reef National Park. Riders can continue into the park and follow the road north to connect with the scenic drive or have a support vehicle pick them up inside the park.



